
Option C - An enclosed harbour

\$8 million*





- 1 Widened boat ramp made with porous structure to diffuse wave energy
- 2 Longer groyne to the north of the boat ramp
- 3 Large spur from the breakwater Material and height of spur and groyne to be determined

- Safe boat launching and retrieval 100 per cent of the time
- Effectively provides safe launching and retrieval in all weather conditions
- Up to 100 per cent reduction in wave height
- Greatest visual impact
- Greatest potential for environmental impacts

\$8 million capital works*, \$400,000 annual maintenance This option would also require extensive rehabilitation of Breakwater estimated \$4m to \$5m)

Economic impact

analysis in order to identify the value of the precinct in its current format

The analysis will not only consider the physical value of the assets, but also their broader value to the community (e.g. recreational use) and contribution to tourism and character of the region. Employment, visitation and economic activity within the precinct is being reviewed, along with an assessment of current uses and major activities.

When it becomes available this analysis will be made available online at

www.yoursaywarrnambool.vic.gov.au

Do you have any other comments?

Please rank Option C

(1 being most preferred, 3 being least preferred)

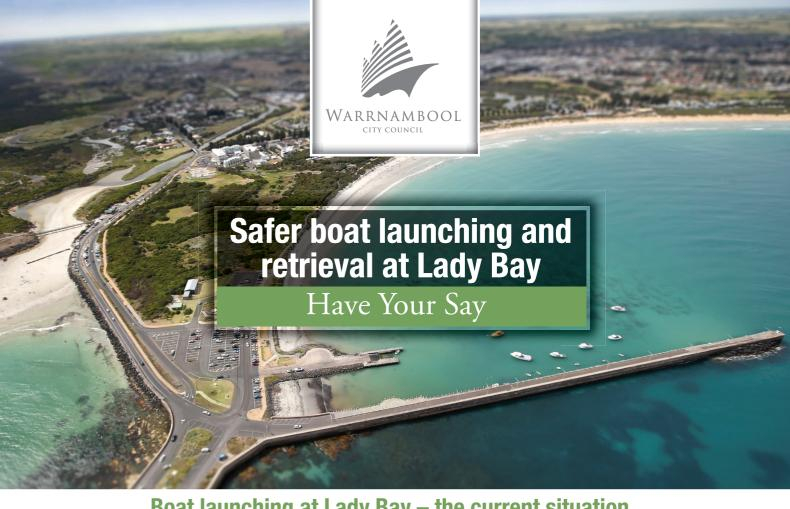


Safer Boating on Lady Bay - Have Your Say

You can also go online to have your say on Lady Bay, go to: www.yoursaywarrnambool.com.au

Council will also be setting up a Listening Post in the CBD where people will have an opportunity to let the Council know how they fee about the safer boating options. Dates and times for the Listening Post will be announced shortly.

You can also provide feedback by filling out the form below and dropping it into the Civic Centre at 25 Liebig Street, Warrnambool.



Boat launching at Lady Bay – the current situation

The Port of Warrnambool is a Victorian Government-owned asset managed by Warrnambool City Council.

Over the past five years the boat ramp has been upgraded along with a lower landing attached to the Breakwater. Work has also been carried out on the historic Breakwater including rendering of the stone and concrete blocks and installation of new lights. The ramp is also cleaned when conditions allow.

In 2010 major strategic dredging was undertaken with follow-up dredging in 2012 and 2013.

A wave study showed the dredging was effective in reducing wave height. Australian boat launching standards recommend launching in waves less than 20cm in height. The wave study showed that as a result of dredging it was safe to launch and retrieve boats 60 per cent of the time.

Warrnambool City Council made a commitment in its Council Plan to review the needs of Lady Bay users, including those who use the bay for boating. This project, which considers the safer launching and retrieval of boats on Lady Bay, forms a key part of that commitment.

A major decision for Warrnambool



As Victoria's largest coastal city outside of Port Phillip Bay, much of what makes Warrnambool great is about our connection

Swimming, fishing, surfing, walking, boating and admiring the natural beauty of Lady

Council is committed to improving boat launching and retrieval facilities in Lady Bay while avoiding any potentially irreversible damage to our most important natural asset.

Strategic dredging carried out by the Council in 2010 brought about a reduction in wave height around the boat ramp. In November last year Council established technical and community reference groups to investigate further options to make launching and retrieving boats at Lady Bay safer.

The reference groups comprising scientists, Lady Bay user group representatives and members of the public, have identified three preferred safer boating options.

These options are outlined in this document. With each option, the benefits of improving boating facilities must be weighed against the potential impact on the environment, Council's budget and on the amenity of all those who enjoy Lady Bay.

Before us is a major decision with the potential to cause significant change to Lady Bay. It's vital we get it right.

Council is now eager to receive public feedback on the options before the development of a master plan.

Cr Michael Neoh

Warrnambool City Council























Safer boat launching and retrieval at Lady Bay

Option A - **Upgrade existing facilities**

\$1.5 million





- 1 Widened boat ramp made with porous structure to diffuse wave
- Wave heights to be managed by continuation of dredging

- Boats able to be launched 90 per cent of the time (this is about the percentage of time for which it would be safe for small craft to venture beyond the Breakwater)
 Up to 50 per cent reduction in wave height
 Least potential for negative environmental impacts

- Least protection from short waves

Estimated cost

\$1.5 million capital works, \$250,000 annual maintenance


Do you have any other comments?

Please rank Option A (1 being most preferred, 3 being least preferred)



Option B - Breakwater spur and artificial groyne

\$3.2 million



- 1 Widened boat ramp made with porous structure to diffuse wave energy
- **2** Groyne to the north of boat ramp
- **3** Spur emerging from breakwater to the east of the ramp Material and height of spur and groyne to be determined

- Groyne will help reduce sand build-up at the ramp, stabilise the beach
- Up to 75% reduction in wave height
- Effectively provides safe launching and retrieval in all weather conditions

Greater environmental impact

\$3.2 million capital works, \$200,000 annual maintenance

Do you have any other comments?

Please rank Option B

(1 being most preferred, 3 being least preferred)











